

The Regional Municipality of Durham Information Report

From: Commissioner of Planning and Economic Development

Report: #2018-INFO-60 Date: April 13, 2018

Subject:

Annual Subdivision/Condominium Activity Report for 2017, File: A14-05

Recommendation:

Receive for information

Report:

1. Purpose

1.1 This report provides the annual overview of subdivision and condominium activity in the Region from January 1 to December 31, 2017. This overview focuses on those applications which achieved major milestones in 2017 in terms of: new applications received; applications draft approved; and plans that were registered. This report also compares the 2017 results with 2016.

2. Summary

- 2.1 This report includes tables and maps which show the extent and location of subdivision and condominium activity by area municipality in 2017. A brief summary of the 2017 information is as follows:
 - Applications Received in 2017: 58 (35 subdivision and 23 condominium);
 representing 5,159 residential units (see Table 1);
 - Plans Draft Approved in 2017: 37 (22 subdivision and 15 condominium) representing 2,509 residential units (see Table 2);

- Plans Registered in 2017: 38 (29 subdivision, 8 condominium and 1 industrial), representing 3,108 residential units and 8 industrial units (see Table 3);
- Total number of Active Subdivision and Condominium Applications in Durham Region in 2017: 375 applications (276 plans of subdivision, 99 plans of condominium) representing 34,329 draft approved residential units and 24,159 residential units in-process (i.e. not yet draft approved) (see Table 4).

3. Subdivision and Condominium Applications Received

- 3.1 In 2017, 58 subdivision and condominium applications were received Region-wide compared to 57 applications in 2016. Of these 58 applications, there were 35 residential plans of subdivision, 9 standard residential plans of condominium, and 14 common element plans of condominium.¹
- 3.2 The total number of residential units within the subdivision and standard condominium plans was 5,159 compared to 8,816 in 2016. Approximately 45 per cent of the proposed residential units in applications received in 2017 were located in the City of Oshawa, with about half of these proposed units within one development proposal situated in the Kedron area. The Municipality of Clarington and the Town of Whitby accounted for about 19 per cent and 17 per cent of the proposed residential units respectively, while approximately 14 per cent of the proposed residential units in applications received in 2017 were located in the City of Pickering. The Townships of Brock and Uxbridge each accounted for about 2 per cent of the residential units within proposed draft plans of subdivision and condominium. A small number of residential units were also within proposed draft plans of subdivision and condominium within the Town of Ajax and the Township of Scugog.

4. Draft Approved Plans

4.1 In 2017, 37 plans were draft approved, compared to 35 in 2016. Of the 37 plans draft approved, 12 were in the form of common element plans of condominium.

^{1.} A common element plan of condominium is typically comprised of private roadways, parking, and other common areas, and do not include any residential units.

- 4.2 The number of residential units within draft approved plans was 2,509 units in 2017, compared to 5,774 units in 2016.
- 4.3 In 2017, almost 38 per cent (945) of the residential units within draft approved plans were in the Town of Whitby. Approximately 27 per cent (667) were in the Municipality of Clarington and 22 per cent (559) were in the City of Pickering. The remaining residential units in draft approved plans were found in the Town of Ajax (112 units), the Township of Scugog (99 units), and the City of Oshawa (76 units).

5. Registered Plans

- 5.1 The number of registrations of plans of subdivision and condominium increased from 32 in 2016 to 38 in 2017, representing an increase in residential units from 3,091 (2016) to 3,108 (2017) within these forms of development.
- 5.2 The Municipality of Clarington and the Town of Whitby combined for approximately 59 per cent of the total number of residential units within plans that were registered in 2017, with 1,040 units and 803 units respectively. The City of Oshawa (531 units) and the Town of Ajax (439 units) had approximately 17 per cent and 14 per cent respectively and the City of Pickering had approximately 6 per cent of the residential units within registered plans, with the remainder in the Townships of Brock and Uxbridge.

6. Residential Units by Type

- 6.1 The proportion of single detached units in **subdivision and condominium applications received** decreased from 35 per cent in 2016 to 30 per cent in 2017. The proportion of apartments also decreased from 38 per cent in 2016 to 25 per cent in 2017. However, the proportion of townhouse units within these application types increased significantly from 21 per cent in 2016 to 43 per cent in 2017.
- 6.2 Single and semi-detached units together represented almost 34 per cent (1,091) of the total 2,509 residential units within **draft approved plans** in 2017, considerably lower than the 52 per cent proportion of the total 5,774 units within draft approved plans experienced in 2016. The proportion of multiple or townhouse units in draft approved plans increased from 40 per cent (2,314) in 2016 to about 45 per cent (1,120) in 2017. The proportion of apartment units in draft approved plans increased from 8 per cent (460) in 2016 to 12 per cent (298) in 2017.
- 6.3 The proportion of single detached units in **registered plans** increased considerably from 33 per cent (1,017) of the total 3,091 units in 2016 to 47 per cent (1,456) of the

total 3,108 units in 2017. There was a corresponding significant decrease in the proportion of townhouse units in registered plans from 47 per cent (1,444) in 2016 to 27 per cent (842) in 2017. Overall, there was a significant shift towards lower density dwellings in plans that were registered in 2017.

7. Active Applications

- 7.1 Active applications are comprised of "In Process" applications (i.e. not yet draft approved) and "Draft Approved" plans, which includes plans where the registration extends over more than one phase. At the end of 2017, there were 375 active applications (163 In Process, 212 Draft Approved) (see Table 4). The "In Process" applications propose a total of 24,159 potential residential units. Approximately 71 per cent (17,106) of the In Process units are within the City of Oshawa (10,748) and the City of Pickering (6,358). There were 212 Draft Approved plans at the end of 2017, comprising 34,329 residential units. Approximately 44 per cent (14,998) of the Draft Approved units are within the City of Pickering.
- 7.2 Active applications also include industrial plans of subdivision/condominium. There are currently 32 plans which are either wholly or partially industrial (26 subdivision, 6 condominium) totalling 579 hectares.

8. Current Activity

8.1 During the first quarter of 2018, 6 new subdivision and 3 new condominium applications were received by the Region, representing 1,553 "In Process" residential units. In addition, 4 plans (2 subdivision and 2 condominium), representing an additional 130 units, were draft approved in the first quarter of 2018. There were 2 subdivision plans, representing 347 units, registered in the first quarter of 2018.

9. Conclusion

- 9.1 2017 saw increases in the number of subdivision and condominium applications received; applications draft approved; and applications registered, compared to the previous year.
- 9.2 The proportion of townhouse units increased while the proportion of single-detached dwellings decreased relative to the total applications received. Among applications draft approved, the proportion of townhouses and apartment units increased significantly, while the proportion of single and semi-detached units decreased. These trends are in line with Regional and Provincial policies that

support intensification and more compact urban form.

- 9.3 The number of potential residential units that are "In Process" and "Draft Approved" are sufficient to satisfy Regional Official Plan Policy 4.2.6, which requires that a minimum 3 year supply of residential units be available through intensification and redevelopment, and land in draft approved and registered plans of subdivision/condominium to accommodate residential growth.
- 9.4 A copy of this report will be forwarded to the Area Municipalities for their information.

10. Attachments

Table #1: Subdivision and Condominium Applications Received in 2017

Table #2: Subdivision and Condominium Plans Draft Approved in 2017

Table #3: Subdivision and Condominium Plans Registered in 2017

Table #4: Active Applications by Municipality as of Year End 2017

Table #5: Subdivision Condominium Activity Maps by Area Municipality

Respectfully submitted,

Original signed by

B.E. Bridgeman, MCIP, RPP Commissioner of Planning and Economic Development

TABLE 1 – SUBDIVISION AND CONDOMINIUM APPLICATIONS RECEIVED IN 2017

MUNICIPALITY	RESIDENTIAL SUBDIVISION APPLICATIONS	RESIDENTIAL CONDOMINIUM APPLICATIONS	INDUSTRIAL APPLICATIONS	COMMON ELEMENT CONDOMINIUM APPLICATIONS	SINGLE DETACHED UNITS	SEMI DETACHED UNITS	MULTIPLE ATTACHED UNITS	APARTMENTS	TOTAL
AJAX	0	0	0	2	0	0	16	0	16
BROCK	1	0	0	0	103	0	0	0	103
CLARINGTON	11	0	0	2	456	0	344	172	972
OSHAWA	7	4	0	4	681	0	784	859	2,324
PICKERING	4	1	0	1	16	0	726	0	742
SCUGOG	1	0	0	0	11	0	0	0	11
UXBRIDGE	3	0	0	3	0	0	95	12	107
WHITBY	8	4	0	2	299	54	261	270	884
DURHAM	35	9	0	14	1,566	54	2,226	1,313	5,159

TABLE 2 – SUBDIVISION AND CONDOMINIUM PLANS DRAFT APPROVED IN 2017

MUNICIPALITY	RESIDENTIAL SUBDIVISION APPLICATIONS	RESIDENTIAL CONDOMINIUM APPLICATIONS	INDUSTRIAL APPLICATIONS	NUMBER OF COMMON ELEMENT CONDOMINIUM APPLICATIONS	SINGLE DETACHED UNITS	SEMI DETACHED UNITS	MULTI FAMILY UNITS	APARTMENT UNITS	TOTAL
AJAX	3	0	0	2	112	0	0	0	112
BROCK	0	0	0	0	0	0	0	0	0
CLARINGTON	5	1	0	0	183	0	355	129	667
OSHAWA	3	0	0	2	76	0	0	0	76
PICKERING	3	2	0	1	40	0	350	169	559
SCUGOG	1	0	0	0	99	0	0	0	99
UXBRIDGE	1	0	0	1	0	0	51	0	51
WHITBY	6	0	0	6	429	152	364	0	945
DURHAM	22	3	0	12	939	152	1,120	298	2,509

TABLE 3 – SUBDIVISION AND CONDOMINIUM PLANS REGISTERED IN 2017

MUNICIPALITY	RESIDENTIAL SUBDIVISION REGISTRATIONS	RESIDENTIAL CONDOMINIUM REGISTRATIONS	INDUSTRIAL REGISTRATIONS	COMMON ELEMENT CONDOMINIUM REGISTRATIONS	SINGLE DETACHED UNITS	SEMI DETACHED UNITS	MULTI FAMILY UNITS	APARTMENTS	TOTAL
AJAX	5	0	1*	1	261	72	106	0	439
BROCK	1	0	0	0	42	48	0	0	90
CLARINGTON	9	1	0	0	475	0	430	135	1040
OSHAWA	7	0	0	0	507	24	0	0	531
PICKERING	1	1	0	2	1	6	0	169	176
SCUGOG	0	0	0	0	0	0	0	0	0
UXBRIDGE	1	0	0	1	29	0	0	0	29
WHITBY	5	2	0	0	141	58	306	298	803
DURHAM	29	4	1	4	1456	208	842	602	3,108

^{*} The above registration of an industrial Plan of Condominium involves the creation of eight (8) units within an existing industrial building.

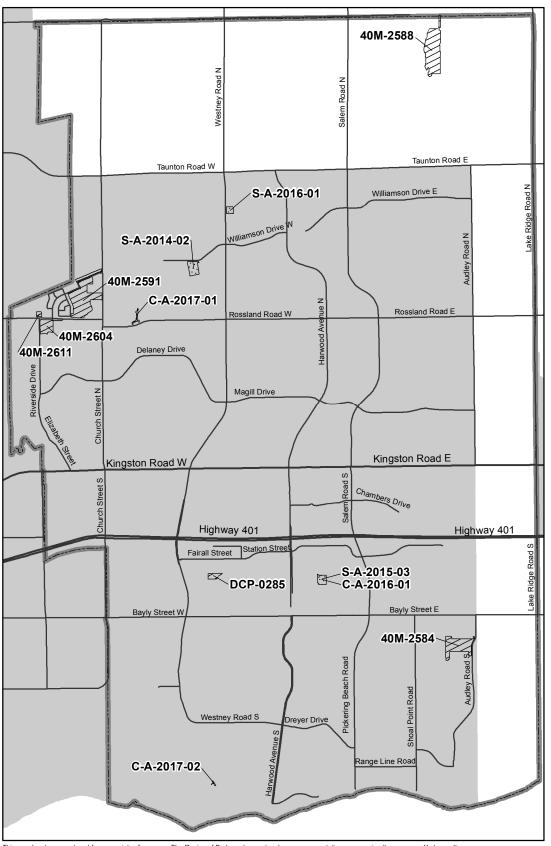
TABLE 4 – ACTIVE SUBDIVISION AND CONDOMINIUM APPLICATIONS BY MUNICIPALITY AS OF YEAR END 2017

MUNICIPALITY	IN PROCESS RESIDENTIAL SUBDIVISION APPLICATIONS	IN PROCESS RESIDENTIAL CONDOMINIUM APPLICATIONS	DRAFT APPROVED RESIDENTIAL SUBDIVISION APPLICATIONS	DRAFT APPROVED RESIDENTIAL CONDOMINIUM APPLICATIONS	TOTAL	IN PROCESS RESIDENTIAL UNITS	DRAFT APPROVED RESIDENTIAL UNITS	TOTAL UNITS
AJAX	10	3	25	10	48	1,693	1,657	3,350
BROCK	5	2	7	1	15	704	983	1,687
CLARINGTON	18	6	38	7	69	2,022	6,153	8,175
OSHAWA	24	16	18	10	68	10,748	3,478	14,226
PICKERING	28	12	32	6	78	6,358	14,998	21,356
SCUGOG	8	0	11	2	21	215	545	760
UXBRIDGE	4	3	6	2	15	166	181	347
WHITBY	17	7	25	12	61	2,253	6,334	8,587
DURHAM	114	49	162	50	375	24,159	34,329	58,488



2017 SUBDIVISION/CONDOMINIUM ACTIVITY AJAX URBAN AREA







Received:

C-A-2017-01 Haber Homes (The Forest) Ltd.
C-A-2017-02 Your Home Developments (Finley) Inc.

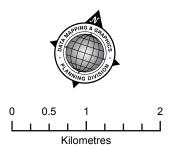
Draft Approved:

C-A-2016-01 King's Crescent Developments Inc.
C-A-2017-01 Haber Homes (The Forest) Ltd.
John Boddy Developments Inc.
S-A-2016-01 King's Crescent Developments Inc.
Graph State Company Company

(Westglen Hous

Registered:

DCP-0285 Ajax Estate Holdings-Cory Silver
40M-2584 John Boddy Homes
40M-2588 Cougs Investments Ltd.
40M-2591 Cougs (Ajax) Ltd. & 1441449 Ont. Inc.
40M-2604 2399478 Ontario Inc.-Dugald Wells
40M-2611 Richpark Homes Ltd., In Trust

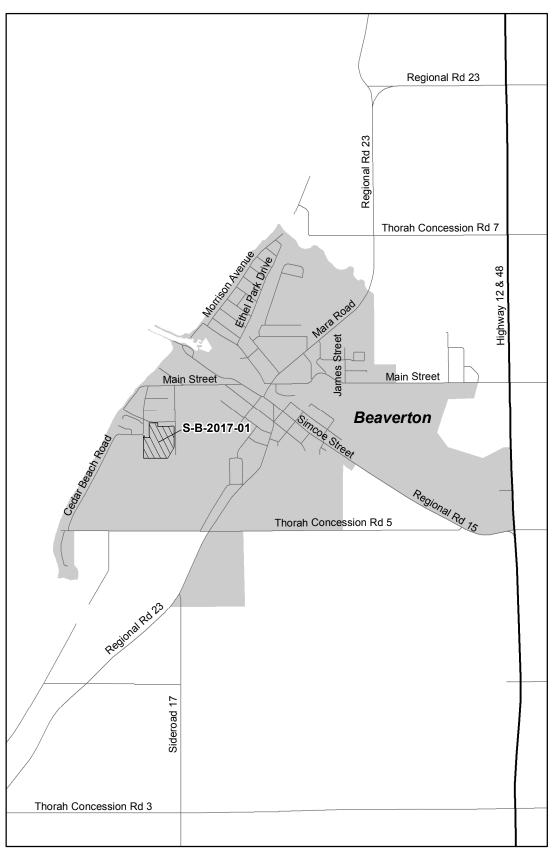


This map has been produced from a variety of sources. The Region of Durham does not make any representations concerning the accuracy, likely results, or reliability of the use of the materials. The Region hereby disclaims all representations and warranties.



2017 SUBDIVISION/CONDOMINIUM ACTIVITY BEAVERTON URBAN AREA, BROCK TOWNSHIP







Received:

S-B-2017-01 333568 Ontario Limited (Maplewood Ave - Beaverton)



This map has been produced from a variety of sources. The Region of Durham does not make any representations concerning the accuracy, likely results, or reliability of the use of the materials. The Region hereby disclaims all representations and warranties.

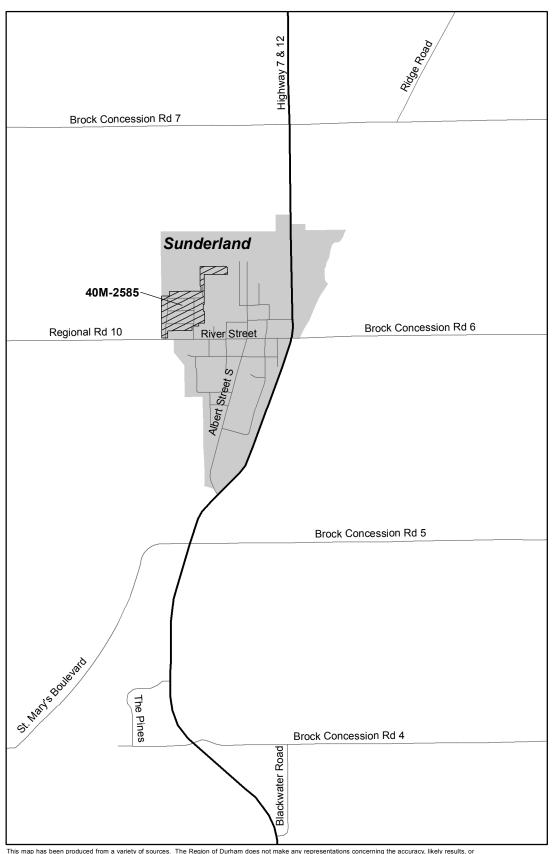
<u>Data Sources:</u> PARCEL DATA © 2017 MPAC and its suppliers. All rights reserved. Not a plan of survey.

<u>Citation:</u> Digital cartography by The Regional Municipality of Durham, Planning Department, April, 2018.



2017 SUBDIVISION/CONDOMINIUM ACTIVITY SUNDERLAND URBAN AREA, BROCK TOWNSHIP








Registered:

40M-2585 The Kaitlin Group Limited

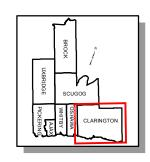


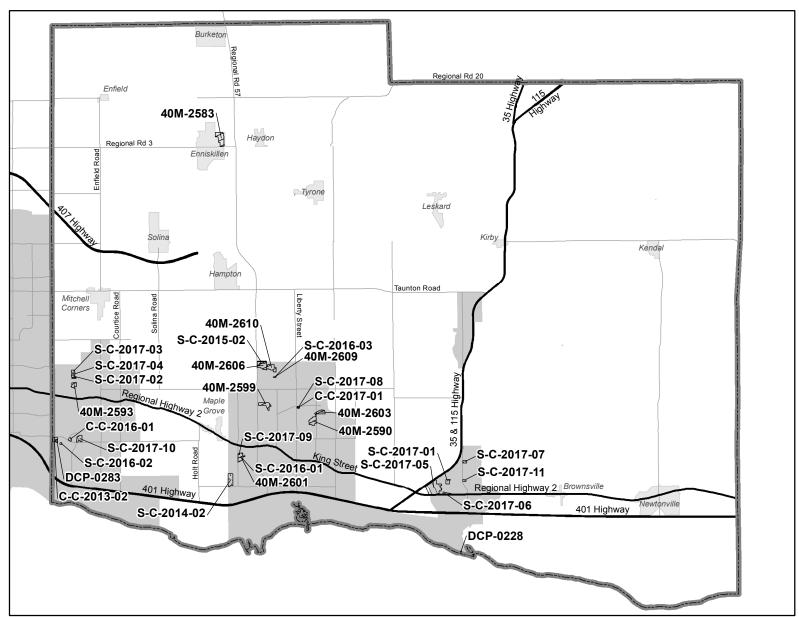
Kilometres

This map has been produced from a variety of sources. The Region of Durham does not make any representations concerning the accuracy, likely results, or reliability of the use of the materials. The Region hereby disclaims all representations and warranties.



2017 SUBDIVISION/CONDOMINIUM ACTIVITY **CLARINGTON URBAN AREA**





2017 Received
2017 Draft Approved
2017 Registered
Roads
Hamlet
Municipal Boundary
Urban Area

Received:

C-C-2016-01	Prestonvale Heights Limited
C-C-2017-01	2510267 Ontario Ltd. c/o Rosella Canonac
S-C-2017-01	Lindvest Properties (Clarington) Limited
S-C-2017-02	Michael Zygocki Limited
S-C-2017-03	Boothia Developments Limited/Schleiss
	Development Company
S-C-2017-04	Clifford Curtis & Baseline Properties Limite
S-C-2017-05	2103386 Ontario Limited / Louisville
	Homes Ltd
S-C-2017-06	Tornat Newcastle Limited
S-C-2017-07	Brookfield Homes (Ontario) Limited

2510267 Ontario Ltd. c/o Rosella Canonaco S-C-2017-08 S-C-2017-09 Wed Investments Ltd. (Modo Bowmanville Towns Ltd.)

S-C-2017-10 National Homes (Prestonvale) Inc.

S-C-2017-11 Tomba Enterprises Ltd.

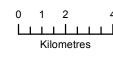
Draft Approved:

C-C-2013-02	H & H Properties Inc.
S-C-2014-02	Bowmanville Village Inc.
S-C-2015-02	2265179 Ontario Inc.
S-C-2016-01	Modo Bowmanville Towns Limited
S-C-2016-02	2399263 Ontario Limited
S-C-2016-03	Akero Developments Inc.

Registered:

DCP-0228	Port of Newcastle
DCP-0283	H & H Properties Inc.
40M-2583	Carruthers Subdivision
40M-2590	Averton Homes Inc.
40M-2593	H. & H. Properties Inc.
40M-2599	South Bowmanville Limited
40M-2601	Modo Bowmanville Towns Limited
40M-2603	Zemer Holdings Ltd.
40M-2606	Baysong Development Inc. / 2084165
	Ontario Ltd., Kemp / 2265719 Ontario II
40M-2609	Akero Developments Inc.

40M-2610 Baysong Development Inc. / 2084165 Ontario Ltd., Kemp



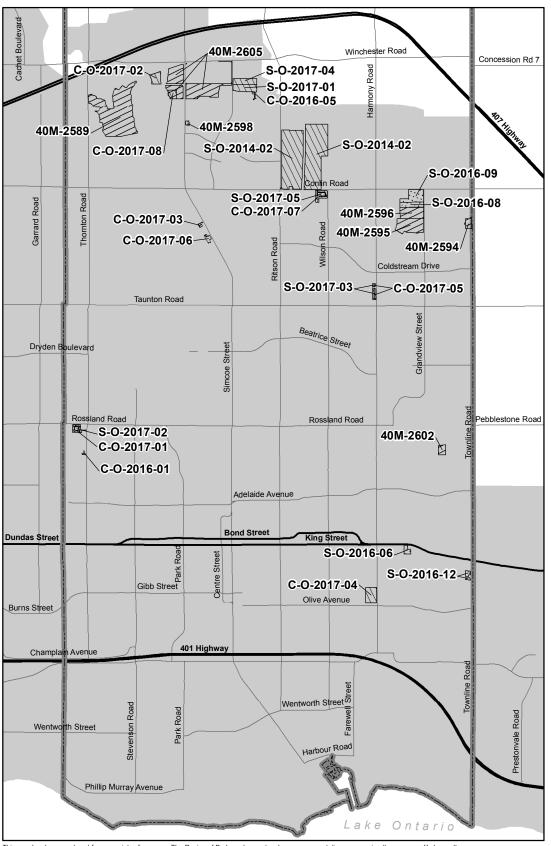


This map has been produced from a variety of sources. The Region of Durham does not make any representations concerning the accuracy, likely results, or reliability of the use of the materials. The Region hereby disclaims all representations and warranties



2017 SUBDIVISION/CONDOMINIUM ACTIVITY OSHAWA URBAN AREA





2017 Received
2017 Draft Approved
2017 Registered
Roads
Municipal Boundary
Urban Area

Received:

C-O-2017-01

C-O-2017-02

C-O-2017-03	Podium Developments (1900 Simcoe Street North Ltd.)
C-O-2017-04	Harmony Taylor Developments Limited
C-O-2017-05	Initialcorp (Harmony Road) Inc.
C-O-2017-06	Podium Developments (1800 Simcoe
	Street North Ltd.)
C-O-2017-07	Stafford Homes Ltd.
C-O-2017-08	Tribute (Simcoe Street) Limited
S-O-2014-02	1608824 Ontario Limited / 1662857
	Ontario Limited / Nideva Properties
S-O-2016-12	1494339 Ontario Limited
S-O-2017-01	Weston Consulting
S-O-2017-02	Delpark Homes (Rossland) Inc.
S-O-2017-03	Initialcorp (Harmony Road) Inc.
S-O-2017-04	Weston Consulting
S-O-2017-05	Stafford Homes Ltd.

Delpark Homes (Rossland) Inc.

2285136 Ontario Limited

Draft Approved:

C-O-2016-01 Gul Jacobi

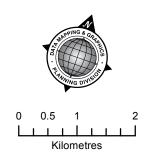
C-O-2016-05	Lindenbrook Properties / 2380409
	Ontario Inc.
S-O-2016-06	1015 King Inv. Ltd.
S-O-2016-08	North Grandview Inc. (Delpark
	Homes - Oshawa)
S-O-2016-09	Upperview Homes (Oshawa) Inc.

Registered: 40M-2589

40M-2594	1494339 Ontario Limited
40M-2595	Silwell Berma Ventures
40M-2596	North Grandview Inc. / Delpark Hom
	(Oshawa)
40M-2598	Minto Communities (Toronto) Inc.
	c/o Michael Olin

Dantonbury c/o Tribute Communities

40M-2602 Beechnut Development Corp. Inc. 40M-2605 RioCan Property Services Trust

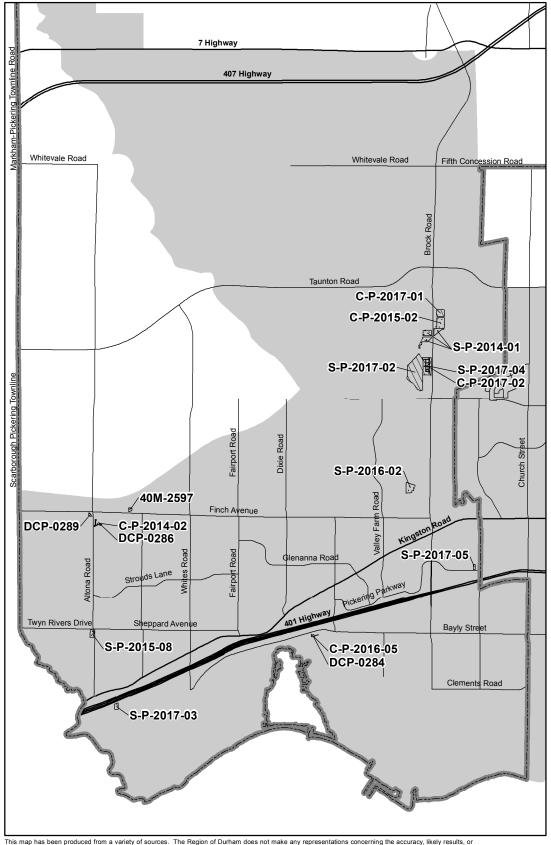


This map has been produced from a variety of sources. The Region of Durham does not make any representations concerning the accuracy, likely results, or reliability of the use of the materials. The Region hereby disclaims all representations and warranties.



2017 SUBDIVISION/CONDOMINIUM ACTIVITY **PICKERING URBAN AREA**







Received:

C-P-2017-01	Averton (Brock) Limited
C-P-2017-02	Madison Brock Limited
S-P-2017-02	9004807 Canada Inc. (Stonepay)
S-P-2017-03	2554569 Ontario Inc.
S-P-2017-04	Madison Brock Limited
S-P-2017-05	CPC II Management Inc.


Draft Approved:

C-P-2014-02	E. Ovide Holdings (Altona) Inc.
C-P-2015-02	Averton (Brock) Limited
C-P-2016-05	SR & R Bay Ridges (Two) Ltd.
S-P-2014-01	Lebovic Enterprises Ltd. / 132099
	Ontario Ltd.

S-P-2015-08 Altona Home Construction Inc. Frontdoor Developments Inc.

Registered:

DCP-0284	SR & R Bay Ridges (Two) Ltd.
DCP-0286	E. Ovide Holdings (Altona) Inc.
DCP-0289	Nanak Creations Inc.
40M 2507	Lazaridia 9 Laujavilla Hamaa Lta

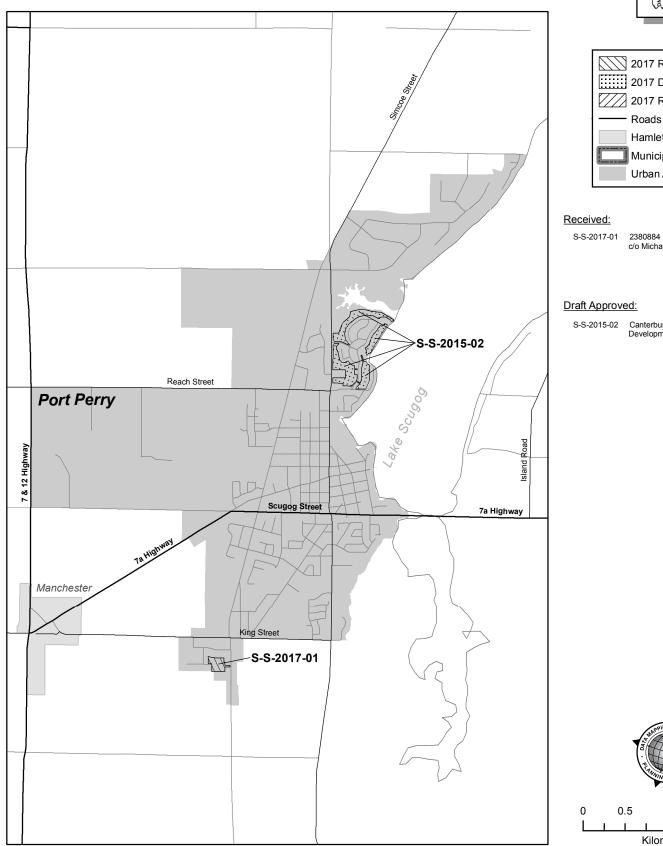


This map has been produced from a variety of sources. The Region of Durham does not make any representations concerning the accuracy, likely results, or reliability of the use of the materials. The Region hereby disclaims all representations and warranties.



2017 SUBDIVISION/CONDOMINIUM ACTIVITY PORT PERRY URBAN AREA, TOWNSHIP OF SCUGOG







2380884 Ontario Limited

c/o Michael Brown

Canterbury Land Development Corporation

This map has been produced from a variety of sources. The Region of Durham does not make any representations concerning the accuracy, likely results, or reliability of the use of the materials. The Region hereby disclaims all representations and warranties.

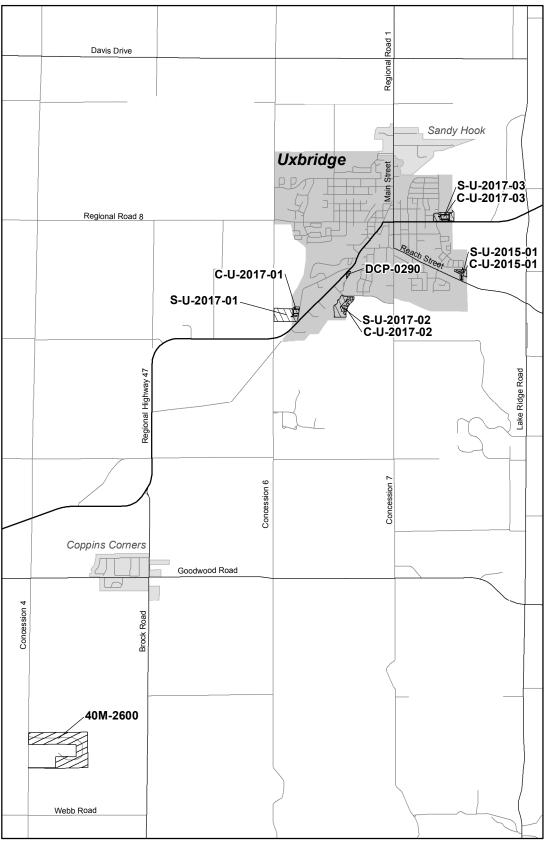
Data Sources: PARCEL DATA © 2017 MPAC and its suppliers. All rights reserved. Not a plan of survey.

Citation: Digital cartography by The Regional Municipality of Durham, Planning & Economic Development Department, Planning Division, April, 2018.



2017 SUBDIVISION/CONDOMINIUM ACTIVITY UXBRIDGE URBAN AREA







Received:

C-U-2017-01 Moorefield Properties Ltd.
C-U-2017-02 Saleville Developments (IV) Ltd.
C-U-2017-03 Evendale Developments Limited
S-U-2017-01 Moorefield Properties Ltd.
S-U-2017-02 Saleville Developments (IV) Ltd.
S-U-2017-03 Evendale Developments Limited

Draft Approved:

C-U-2015-01 Robert & Donna Kennedy S-U-2015-01 Robert & Donna Kennedy

Registered:

DCP-0290 40M-2600 Orpheus Investment Company Limited Oxford Developments / 711371

Ontario Corp.

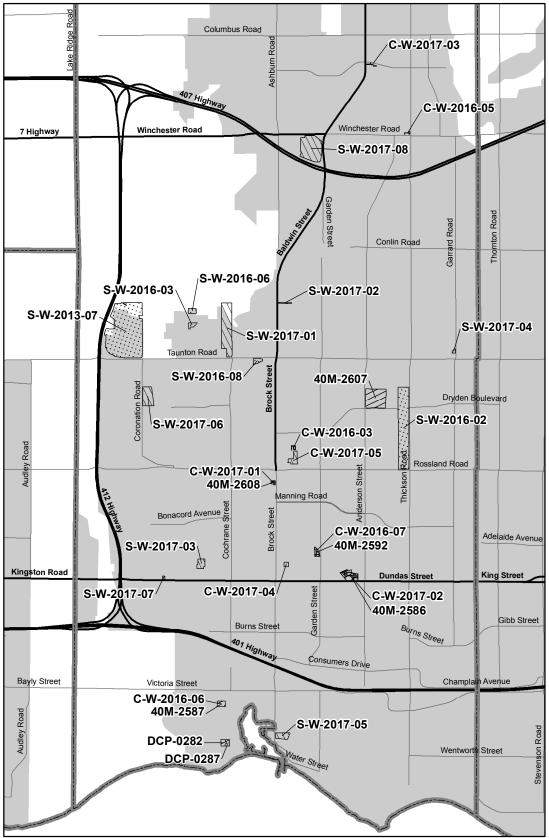


This map has been produced from a variety of sources. The Region of Durham does not make any representations concerning the accuracy, likely results, or reliability of the use of the materials. The Region hereby disclaims all representations and warranties.



2017 SUBDIVISION/CONDOMINIUM ACTIVITY WHITBY URBAN AREA





2017 Received 2017 Draft Approved 2017 Registered Roads Municipal Boundary Urban Area

2370527 Ontario Inc. o/a Garden

Received:

C-W-2016-07

C-W-2017-01	Matanda Homes Limited
C-W-2017-02	1010 Dundas East Developments Inc.
C-W-2017-03	Brooklin Meadows Limited
C-W-2017-04	1816634 Ontario Ltd./Jamie MacInnis
C-W-2017-05	Whitby (Brock and Rossland)
	Developments
S-W-2017-01	Cedar City TFP Whitby
	Developments Inc.
S-W-2017-02	Mill Tree Developments Inc.
S-W-2017-03	The Inverlynn Estate Ltd.
S-W-2017-04	2500564 Ontario Limited
S-W-2017-05	Brookfield Homes (Ontario)
	Whitby Limited
S-W-2017-06	3425 Coronation Developments
	Limited
S-W-2017-07	Manorgate Homes (Whitby) Inc.
S-W-2017-08	Winash Developments Limited

Street Village

Draft Approved:

ī		
	C-W-2016-03	Whitby (Brock and Rossland) Developments
	C-W-2016-05	Brooklin Meadows Limited
	C-W-2016-06	Courtice North Inc.
	C-W-2016-07	2370527 Ontario Inc. o/a Garden
		Street Village
	C-W-2017-01	Matanda Homes Limited
	C-W-2017-02	1010 Dundas East Developments Inc.
	S-W-2013-07	Whitby Taunton Holdings Ltd. /
		880 Taunton Dev.Ltd.
	S-W-2016-02	Minto (Rossland) Inc.
	S-W-2016-03	Country Lane Estates Inc.
	S-W-2016-06	Phil Lack (Lack Realty Appraisers &
		Consultants Inc.)
	S-W-2016-08	Greyrock Commercial Construction Limited
	S-W-2017-02	Mill Tree Developments Inc.

Registered:

DCP-0282	Whitby by the Lake Inc.
DCP-0287	Whitby by the Lake Inc.
40M-2586	Kantiium Development & Construction
40M-2587	Courtice North Inc.
40M-2592	2368378 Ontario Inc.
	c/o Golden Falcon Homes
40M-2607	Medallion Developments (Dryden) Limited
40M-2608	Matanda Homes Limited



This map has been produced from a variety of sources. The Region of Durham does not make any representations concerning the accuracy, likely results, or reliability of the use of the materials. The Region hereby disclaims all representations and warranties.