

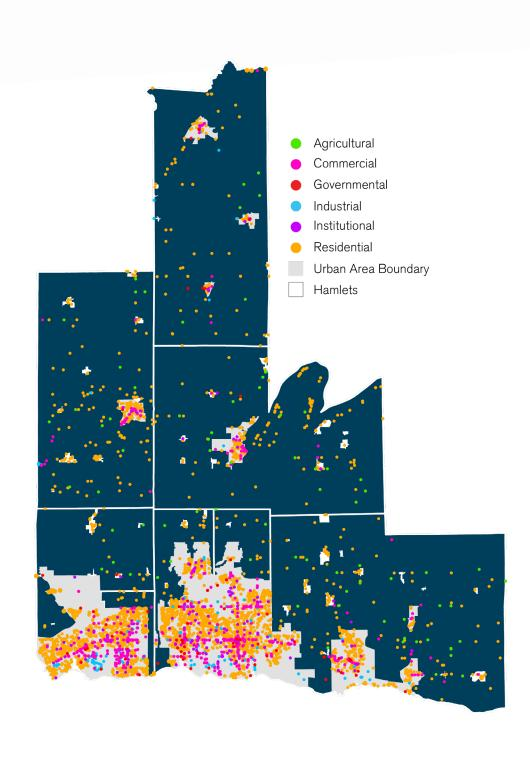
In 2021 Durham's residential sector experienced an increase in both the value (+19%) and number (+17%) of permits for new residential units compared to 2020.

The value of non-residential building permits decreased in Durham (-22%) compared to 2020.

Regional staff will continue to monitor the impact of the COVID-19 pandemic on building activity over the course of 2022.

The Planning and Economic Development Department conducts ongoing monitoring activities to assess the effectiveness of the Durham Regional Official Plan and other Regional policies.

Building activity is also an indicator of regional housing and employment activity, the level of local investment and economic performance.















2021 HIGHLIGHTS



\$2,980,106,465+3.9%

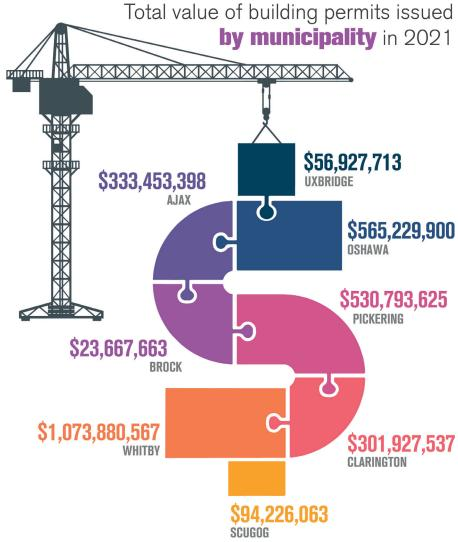
Total value of building permits issued





Total value of residential permits issued





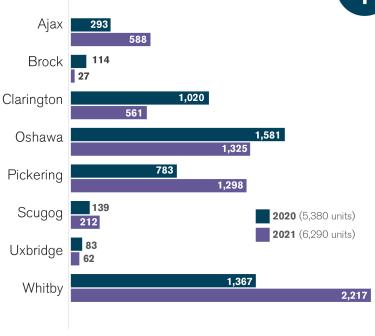
RESIDENTIAL

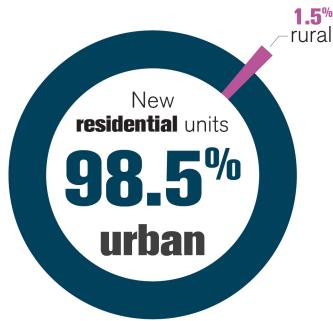
New residential units **by municipality**



\$2.16 billion

of **residential investment** in Durham last year





New residential units by type



33.7% single detached



4.6% semi detached



40.7% town



21% apartment

















GTHA

Residential permit value New residential units by region by region \$1.8 billion Durham Hamilton (6.2%) \$2.2 billion Durham \$1.5 billion 9.4% York Halton (7.9%) Halton \$1.8 million (16.2%)\$1.9 billion Peel \$2.9 billion \$7.1 billion Peel **(22.2%)** Toronto \$7.67 billion 2021 \$2.2 billion York \$3.98 billion Toronto \$848 million (38.2%) Hamilton \$1.2 million Durham Hamilton (5.3%) **9.8**% York Halton (12.4%)(7.5%)\$19.8 2020

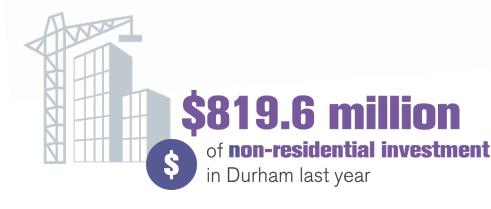
of residential investment

in the GTHA last year

Toronto (48.9%)

Peel (16%)

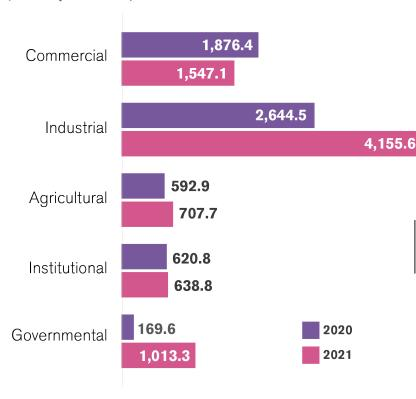
NON-RESIDENTIAL



Non-residential investment by sector



Non-residential **floorspace** ('000 square feet)























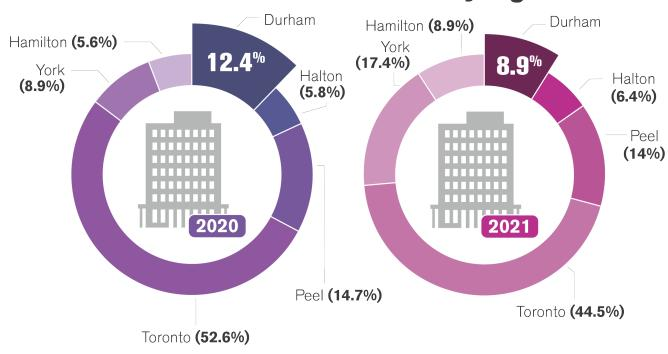


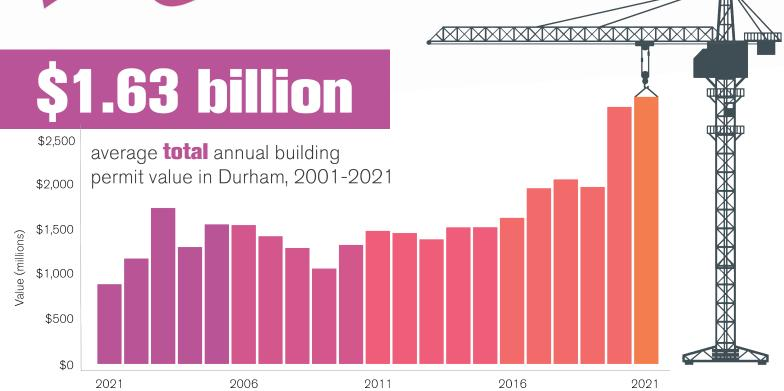
GTHA





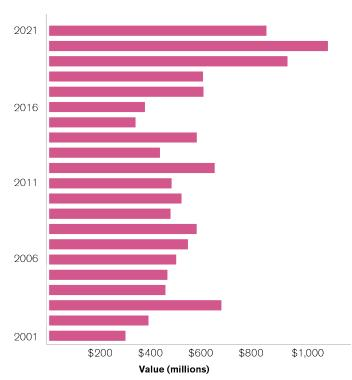
Non-residential investment by region



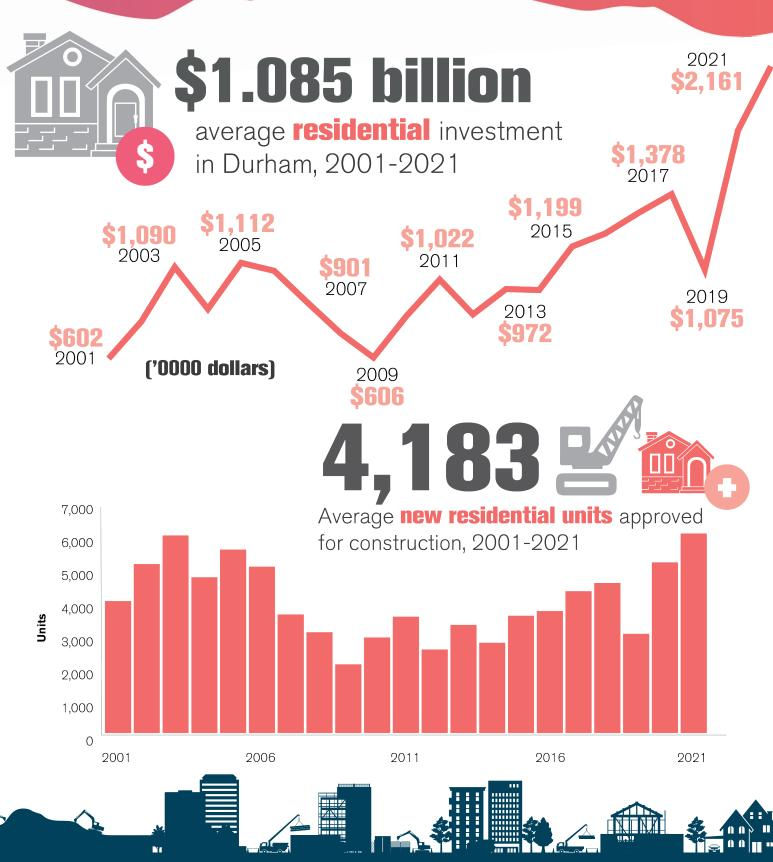




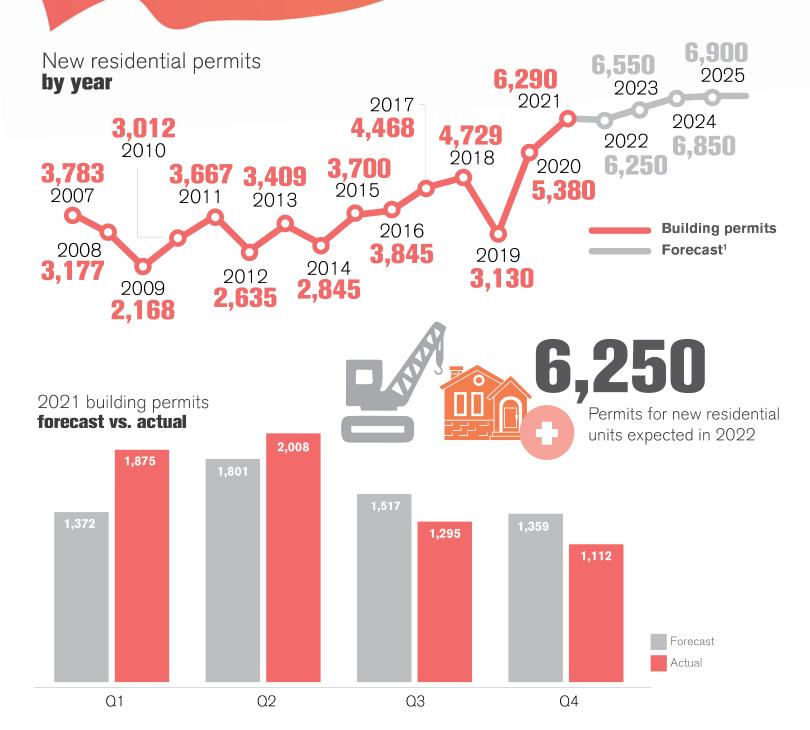
average **non-residential** investment in Durham 2001-2021



TRENDS



FORECAST





Note: The building permit forecasts are based on achieving Durham's overall population forecast of 960,000 to 2031 as identified in the current Regional Official Plan, which is based on the 2006 Growth Plan. The population forecasts will be updated to 2051 upon the completion of the municipal comprehensive review, which is currently underway.

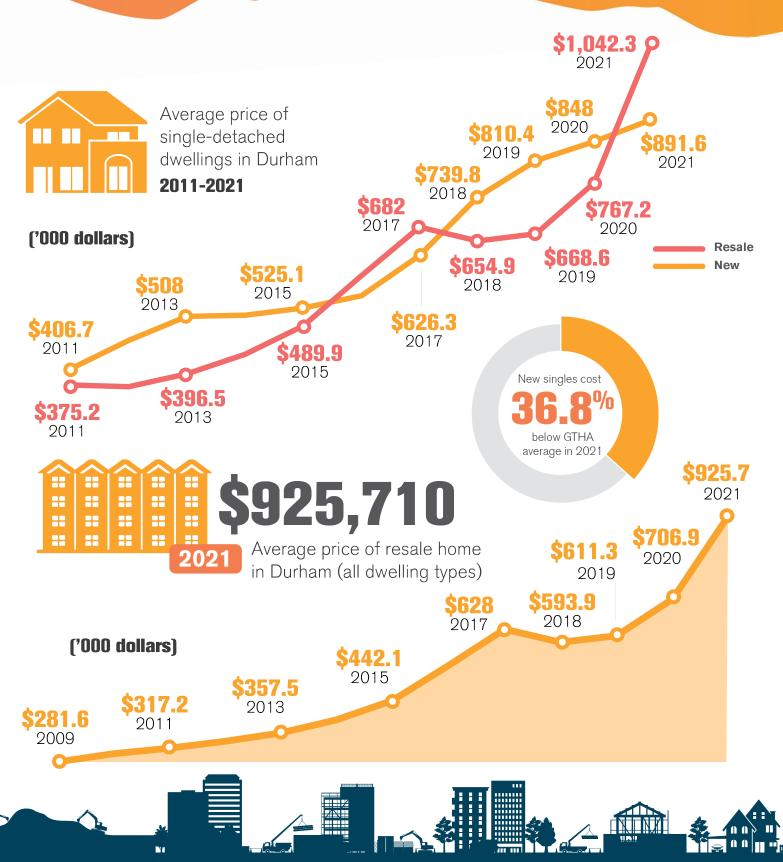








HOUSING MARKET





The Regional Municipality of Durham

Planning & Economic Development Department 605 Rossland Road East., Whitby, ON L1N 6A3 905-668-7711 or 1-800-372-1102

www.durham.ca

