# Rural Employment Areas (Townships of Brock and Uxbridge)

### **Net Employment Areas**

#### **Development Status**

Built

Linda

Underutilized

Vacant
Constrained

#### **Servicing Status**

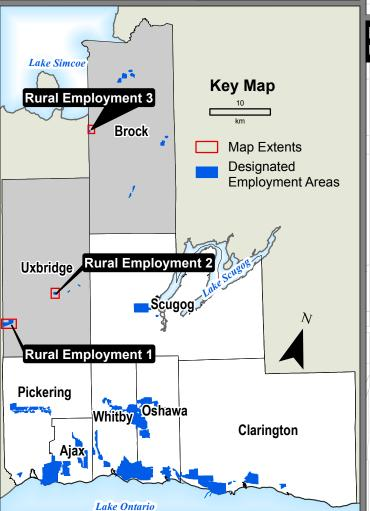
Serviced-Water Only

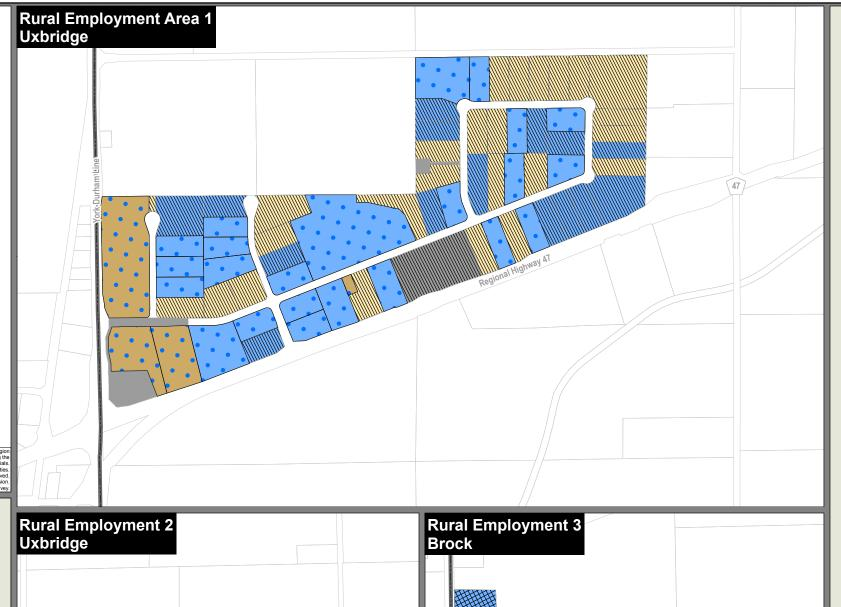
|||||| Potentially Serviceable-Water Only

Serviced-Private Water and Sewer

Serviceable-Private Water and Sewer

This map has been produced from a variety of sources. The Regic of Durham does not make any representations concerning th accuracy, likely results, or reliability of the use of the material. The Region hereby disclaims all representations and warrantie PARCEL DATA © 2018 MPAC and its suppliers. All rights reserve May and the reproduced without nemission.

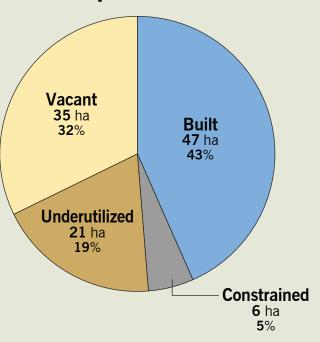




## **Employment Area**

- Total employment area:\*...... 116 hectares
- Net employment area:\*\*\*...... 108 hectares

## **Development Status**



	VACANT	
Servicing Status	hectare	Percent
Potentially Serviceable (Water &		
Sewer within 500 meters)	22.81	65.6%
Potentially Serviceable (Water only		
within 500 meters)	11.95	34.4%
Vacant Land Total	34.76	

	UNDERUTILIZED	
Servicing Status	hectare	Percent
Potentially Serviceable (Water &		
Sewer within 500 meters)	10.96	53.4%
Potentially Serviceable (Water only		
within 500 meters)	9.58	46.6%
Underutilized Total	20.54	

<sup>\*</sup>Employment Related Areas (ERAs) are not included

<sup>\*\*</sup>Land areas for major infastructure such as highways, hydro corridors and other utilities and local roads are not included.