

### **Net Employment Areas**

#### **Development Status**

**Built** 

Underutilized

Vacant

Constrained

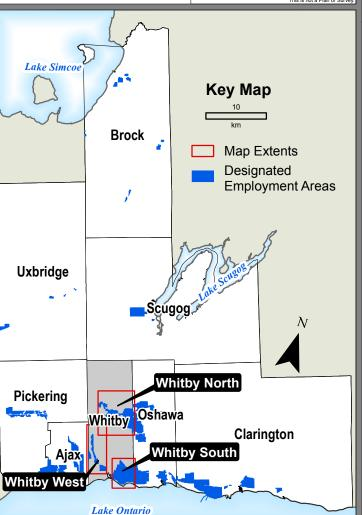
### **Servicing Status**

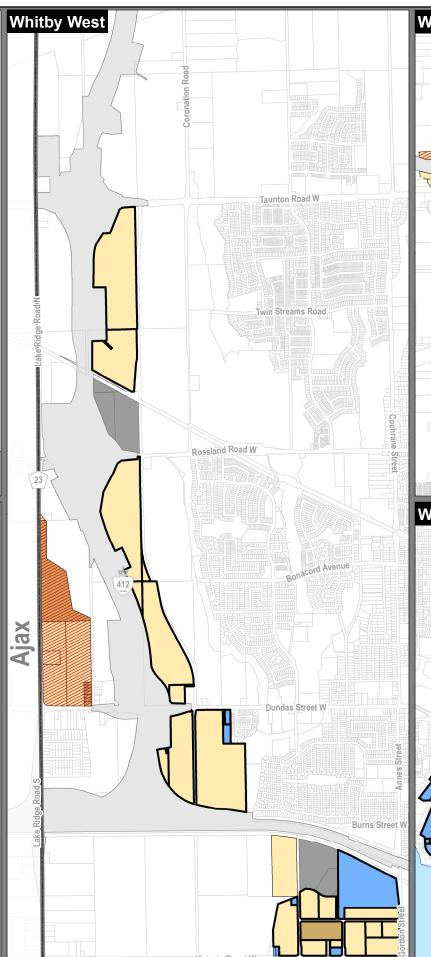
Fully Serviced

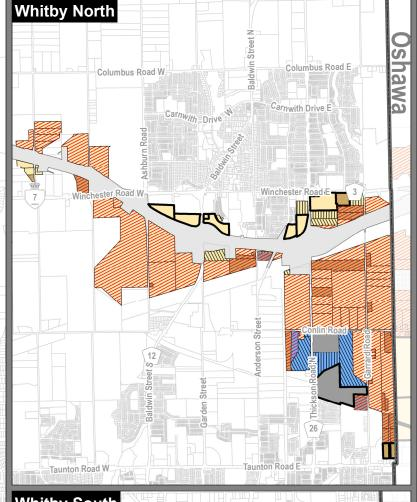
Potentially Serviceable-Water & Sewer

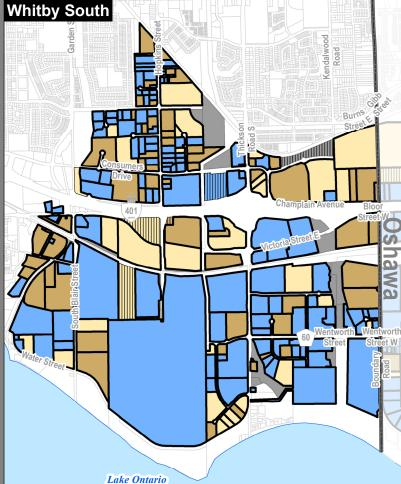
||||||| Potentially Serviceable-Water Only

Mot Serviced





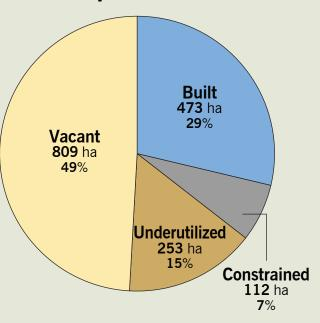




# **Employment Area**

- Total employment area:\*...... 1,970 hectares
- Net employment area:\*\*\*........ 1,647 hectares

# **Development Status**



	VACANT	
Servicing Status	hectare	Percent
Fully Serviced	309.19	38.2%
Potentially Serviceable (Water &		
Sewer within 500 meters)	28.27	3.5%
Potentially Serviceable (Water only		
within 500 meters)	15.24	1.9%
Not Serviced	456.42	56.4%
Vacant Land Total	809.11	

	UNDERUTILIZED	
Servicing Status	hectare	Percent
Fully Serviced	175.75	69.4%
Potentially Serviceable (Water &		
Sewer within 500 meters)	0.46	0.2%
P0tentially Serviceable (Water only		
within 500 meters)	0.66	0.3%
Not Serviced	76.46	30.2%
Underutilized Total	253.33	

<sup>\*</sup>Employment Related Areas (ERAs) are not included

<sup>\*\*</sup>Land areas for major infastructure such as highways, hydro corridors and other utilities and local roads are not included.